

SAVI Neighborhood Boundary Atlas & Methodology

Community Profile Tool March 2023

Data can be searched for 51 Evansville city neighborhoods within the SAVI Community Profile Tool. Efforts were made to verify that these boundaries are accurate and consistent with boundaries used by stakeholders, including nonprofits, neighborhood revitalization efforts, and city/county government.

The neighborhood boundaries are built from U.S. Census Block Group data using a 25% rule of thumb and visual estimation. If less than 25% of a Census tract is found in the neighborhood boundary, it is excluded from that neighborhood. Said another way, the boundaries propose only to include tracts where most of the tract, roughly 75% or more, is found within that boundary.

Using Census Block Groups provides the most accurate data for these small geographic areas; however, some data sources do not provide their data down to the block group level. Therefore, data available at the neighborhood level may be limited.

Though this methodology was deemed acceptable by a group of community stakeholders, alternatives can be explored. Building the boundaries from U.S. Census Tract data instead of Block Group data can be considered in the future if these data limitations restrict SAVI's usefulness in the region.

The following pages include visuals of the Evansville city neighborhood boundaries as assessed for inclusion in the SAVI Community Profiles Tool. Block Group numbers are identified. Those not recommended for inclusion in SAVI due to issues with the 25% rule of thumb are noted. Neighborhoods currently not included can be added as data boundaries are clarified.

Questions? Contact Us

Akin Park Neighborhood Association

Block Group 181630008003



<u>Alvord Boulevard Neighborhood Association</u>

Block Group 181630004003



Arcadian Acres Civic Association

Block Group 181630038053



Ballard Neighborhood Association

Block Groups 181630014001 and 181630014002



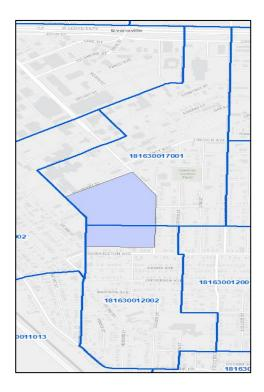
Bellemeade Bayard Park Neighborhood Association

Block Groups 181630015001 and 181630015002

Blackford's Grove Neighborhood Association

Does not meet 25% criteria for any Block Group.

Neighborhood not included in SAVI.



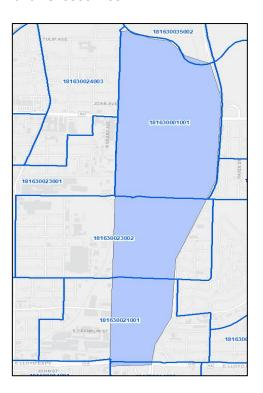
Blue Grass/Pigeon Neighborhood Association

Block Group 181630102081



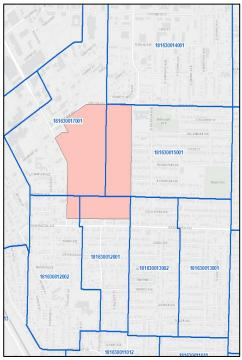
Business 41 Improvement Association

Block Groups 181630001001, 181630023002, and 181630021001



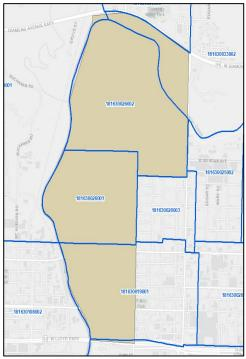
CCIA (Center City Improvement Association)

Block Group 181630017001



CHAIN (Cedar Hall Association for Improvement of the Neighborhood)

Block Groups 181630019001, 181630026001, and 181630026002



Country Club Manor Neighborhood Association

Block Group 181630033001



Cullen/Hoosier Neighborhood Association

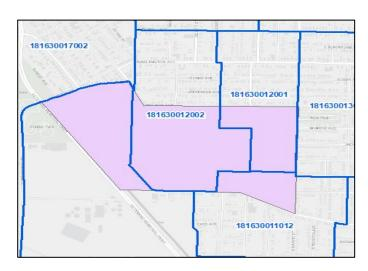
Does not meet 25% criteria for any Block Group.

Neighborhood not included in SAVI.



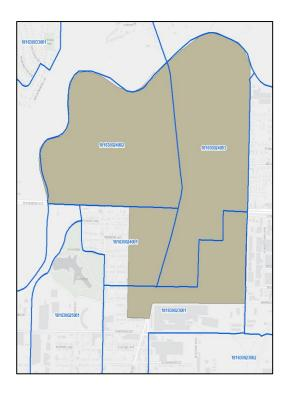
Culver Neighborhood Association

Block Groups 181630012001 and 181630012002



<u>Diamond-Stringtown Neighborhood Association</u>

Block Groups 181630024001, 181630024002, and 181630024003



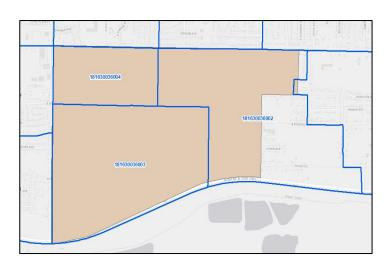
Downtown Neighborhood Association

Block Groups 181630018001, 181630017001, and 181630014001



Eastview Neighborhood Association

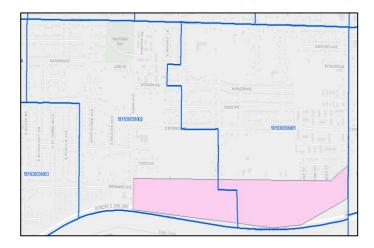
Block Groups 181630036002, 181630036003, and 181630036004



Fickas Road Neighborhood Association

Does not meet 25% criteria for any Block Group.

Neighborhood not included in SAVI.



First Avenue West Neighborhood Association

Block Group 181630039001



Glenwood Neighborhood Association

Block Groups 181630011013, 181630011012, and 181630011011



Goosetown Neighborhood Association

Block Groups 181630012002 and 181630012001



Greater Lincolnshire Neighborhood Association

Block Groups 181630006001 and 181630006002

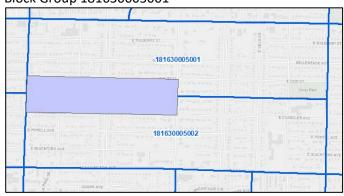
Helfrich Neighborhood Association

Block Groups 181630030002 and 181630030003



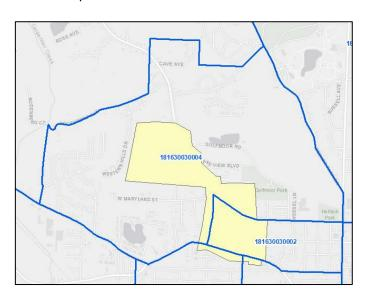
Gum-Bayard Park-Chandler Neighborhood Association

Block Group 181630005001



Hilltop Neighborhood Association

Block Group 181630030002



Howell Neighborhood Association

Block Groups 181630031002 and 181630031003



Indian Woods/Windsong Neighborhood Association

Block Group 181630038051



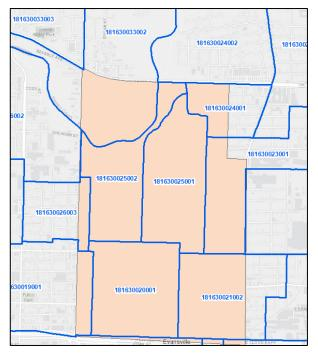
<u>Iroquois Garden Neighborhood Association</u>

Block Group 181630037011



Jacobsville Neighborhood Improvement Association

Block Groups 181630024001, 181630025002, 181630025001, 181630023001, 181630020001, and 181630021002



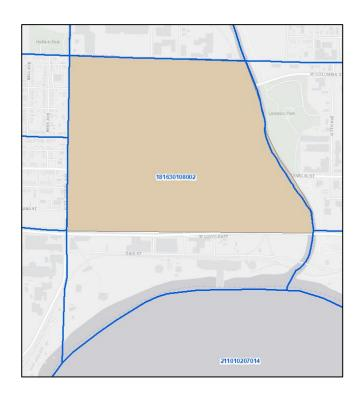
Knight Neighborhood Association

Block Group 181630010001



Lamasco Neighborhood Association

Block Group 181630108002



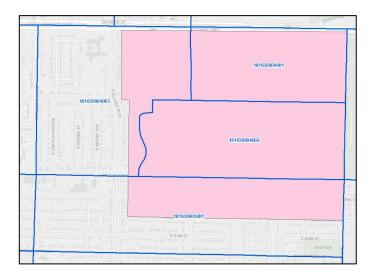
Lorraine Park Neighborhood Association

Block Groups 181630009004 and 181630009005



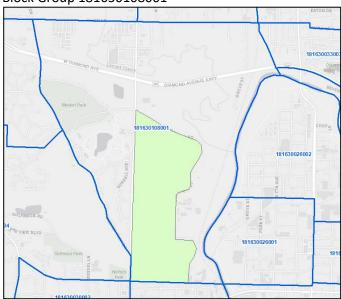
Midtown Neighborhood Association

Block Groups 181630004003, 181630004001, 181630004002, and 181630005001



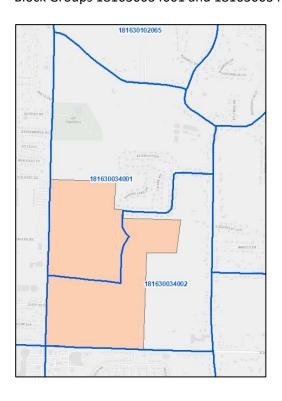
Mt. Auburn Neighborhood Association

Block Group 181630108001



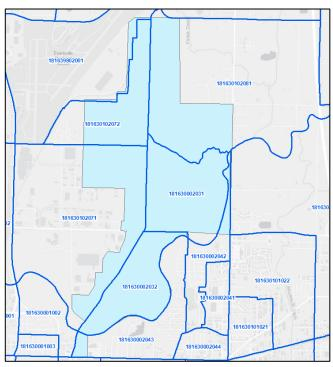
North Country Club Neighborhood Association

Block Groups 181630034001 and 181630034002



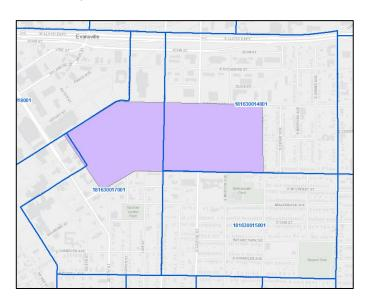
Oak Hill Neighborhood Association

Block Groups 181630102072, 181630102081, 181630002031, and 181630002032



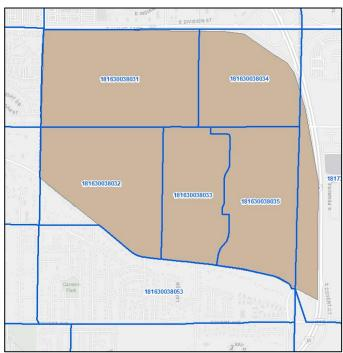
Old Erie Neighborhood Association

Block Groups 181630017001 and 181630014001



Plaza Park Neighborhood Association

Block Groups 181630038031, 181630038032, 181630038033, 181630038034, and 181630038035



Poplar Grove Neighborhood Association

Block Group 181630031001



Presidents Neighborhood Association

Block Groups 181630008001 and 181630008002



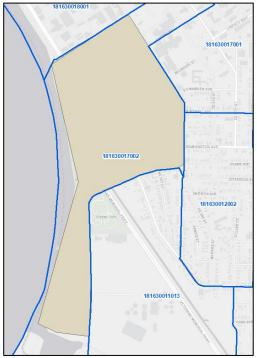
Reitz Hill Neighborhood Association

Block Group 181630108003



Riverside Neighborhood Association

Block Group 181630017002



Ross Center Neighborhood Association

Block Group 181630009003



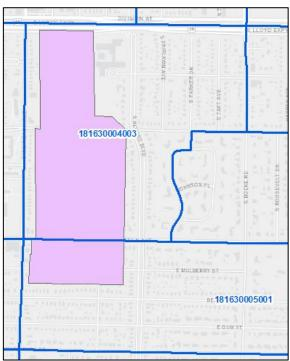
South Dexter Neighborhood Association

Block Group 181630009001



South Lincoln Park Area Neighborhood Association

Block Group 181630004003



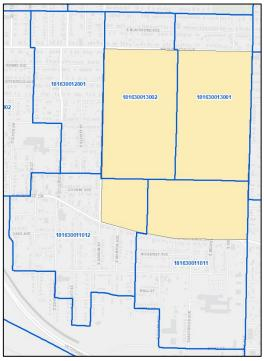
Southeast Side Neighborhood Association

Block Groups 181630009002, 181630009005, and 181630009006



Tepe Park Neighborhood Association

Block Groups 181630013002, 181630013001, and 181630011011



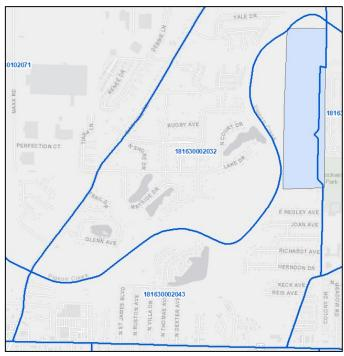
Timber Park Neighborhood Association

STAR Neighborhood Association

Block Groups 181630026003 and 181630019001

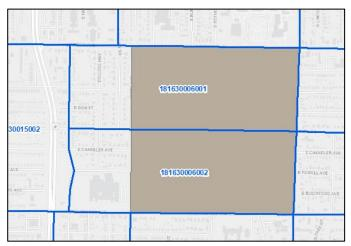


Block Group 181630002043



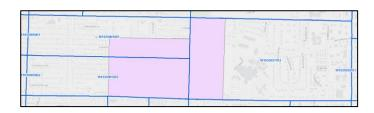
<u>University South Neighborhood Association</u>

Block Groups 181630006001 and 181630006002



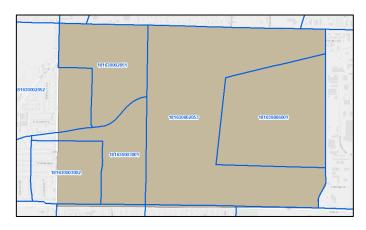
Vann Park Neighborhood Association

Block Groups 181630005001 and 181630005002



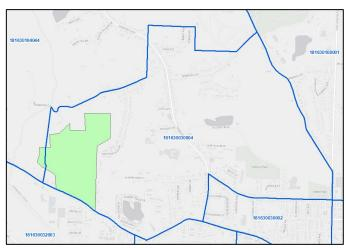
Wesselman Park Neighborhood Association

Block Groups 181630002051, 181630002053, 181630003001, 181630003002, and 181639806001



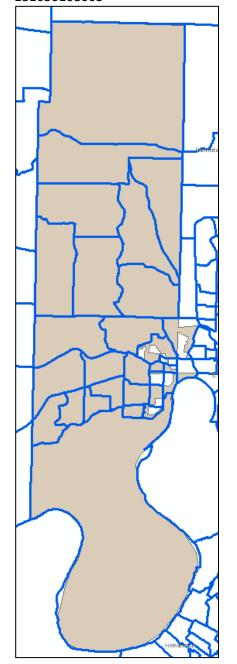
Western Terrace Neighborhood Association

Block Group 181630030004



Westside Improvement Association

Block Groups 181630030001, 181630030003, 181630030004, 181630031002, 181630031003, 181630032001, 181630032002, 181630032003, 181630104041, 181630104042, 181630104043, 181630104044, 181630104051, 181630104052, 181630104053, 181630104061, 181630104062, 181630105011, 181630105012, 181630105013, 181630105021, 181630105022, 181630105023, 181630106001, 181630106002, 181630108001, and 181630108003



Willemette Village Neighborhood Association

Block Groups 181630001002 and 181630001003

